


















# McMillan Sand Filtration Site First Stage and Consolidated PUD




ONING COMMISSION
District of Columbia
CASE NO 13-14 , 2014


# Anne L. Corbett, Project Director











#### The Vision

Honor the **HISTORIC LEGACY** of the McMillan Sand Filtration Site by creating a welcoming place that promotes **HEALTH**, **SUSTAINABILITY** and **JOB OPPORTUNITIES** through an elegant mix of large **OPEN** SPACES, HOMES, SHOPS, **OFFICES** and **RESTAURANTS**.













# **Vision Principles**

- 1. Community Ensure community partnership
- 2. Integration Opportunities for all
- 3. Context Create fabric between existing neighborhood & McMillan
- 4. History Respect history of site
- World-Class Design Development of the highest design quality
- 6. Open Space Significant, contiguous & interspersed open space
- 7. Housing Mixed-income housing
- 8. Retail Neighborhood serving retail
- 9. Commercial Provide jobs & serve adjacent community
- 10. Land Development and Infrastructure -Innovative solutions enhancing quality of life and reducing environmental impacts













## **Community Engagement**

EXHIBIT 5 SAIR LYNCH

WARD 5 COUNCILMEMBER HARRY "TOMMY" THOMAS, JR.,

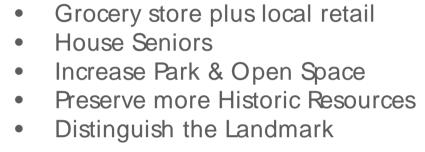
- Collaborative Community Process followed VMP selection as developer competitive RFP
- Over 200 Community Events since 2007
  - Charrettes
  - Open Houses
  - Presentations & Community Forums
- ANC 5E, 5A & 1B
  - 8 Civic Associations
  - McMillan Advisory Group




#### **Master Plan Evolution**


#### Master Plan is a *direct* result of community engagement process

# Key Community Requests Improve Transportation Manage Stormwater





## **Design Evolution – Park & Open Space**



Dec 2008 – 6 AC of Open Space centered on North & South Service Courts

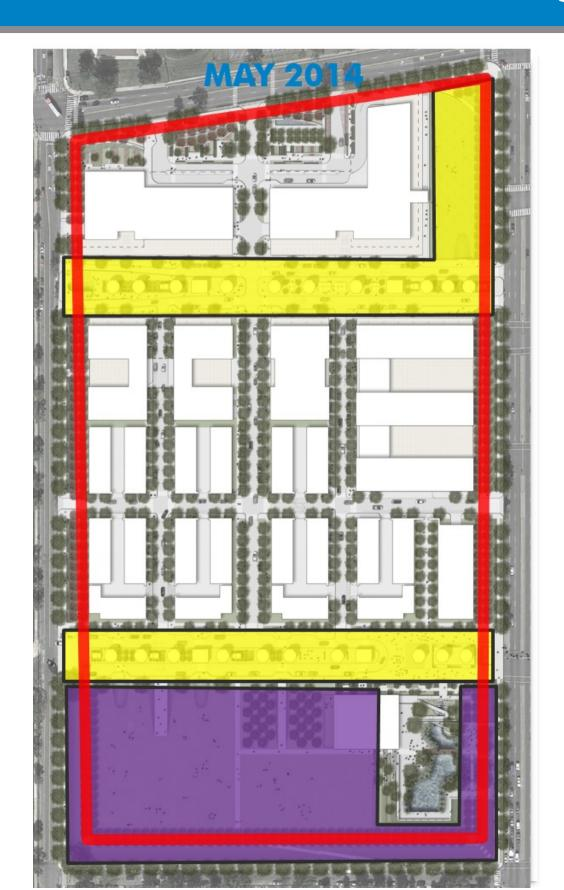


Jan 2011 – 9 AC of Open Space, including addition of Cell 14



May 2014 – 12 AC of Open Space, almost double the 2008 plan

# **Design Evolution – Historic Preservation**



Dec 2008 – 18 historic structures preserved, minimal preservation of underground cells



Jan 2011 – 22 historic structures preserved, Cell 14 & portion of Cell 20, Partial restoration of Olmsted Walk,



May 2014 – All 24 historic structures preserved, Cell 14 & portion of Cell 28, existing topography & Full restoration of Olmsted Walk

## **Programmatic Evolution – Change in Land Use**



Dec 2008 – 263K SF Office, 100K SF Hotel, 1,226 Apts, 205 Rowhouses



Jan 2011 – 1M SF Healthcare, 1,226 Apts, 175 Rowhouses, 5K SF Community Center



April 2013 – 1M SF Healthcare, 525 Apts, 160 Rowhouses, 17K SF Community Center



May 2014 – 1M SF Healthcare, 536 Apts, 146 Rowhouses, 17K SF Community Center